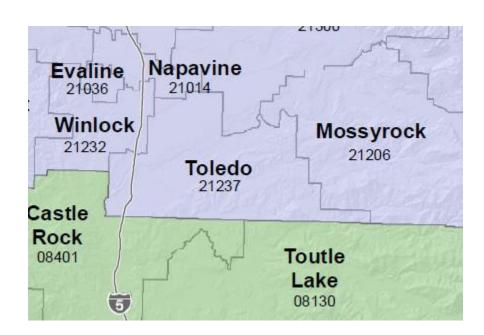
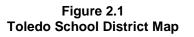
# CH2.0 TOLEDO SCHOOL DISTRICT PROFILE:

#### **2.1 District Location**

The Toledo School District is located on east side of Interstate 5, midway between Portland, OR and Seattle, WA.





The Toledo School District includes the city of Toledo and portions of the city of Vader. The total population within the district's boundaries is approximately 4000. As shown in the Google Earth image in Figure 2.1, the population within the Toledo School District is located east of Interstate 5 and west of Mount Saint Helens.

Figure 2.2 TOLEDO School District and Vicinity

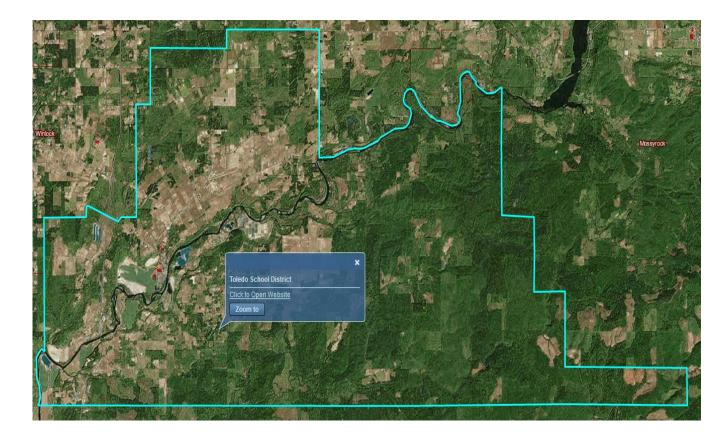


Fig 2.3 Toledo School District Campuses



### 2.2 District Overview

Toledo was officially incorporated on October 10, 1892. Toledo was named by Celeste Rochon after a pioneer side wheel paddle steamer operated by Captain Oren Kellogg of the Kellogg Transportation Company. The boat traveled the Cowlitz River. A picture of the riverboat is hanging downtown next to the drugstore.

The first school in Toledo was called the OK School. It was a one room school house. Most of the children who lived out of the town limits had to ride a boat across the river to and from school until the bridge was built.

The current Middle School was originally the High School until the new High School was built in 1975. While the middle school was being remodeled in 1995, students were relocated for the year to St. Mary's Church and School.

The Cowlitz Indian Tribe made a special Totem Pole for Toledo High School. The town has always used the "Indian" as the School's mascot (of course after receiving permission from the tribe). Recently, a painting was donated to the High School of "Old Ike" who was the last full blooded Cowlitz Indian. His portrait still hangs within the halls of the High School.

The Toledo School District's mission statement is:

"Each child, each day, each classroom."

School Campus	Students (FTE)	Teachers	Administrative and Other Classified Staff
Toledo Elementary (K-5)	310	15	15
Toledo Middle School (6-8)	164	10	10
Toledo High School (9-12)	232	16	7
Cowlitz Prairie Academy (7-12)	37	1	0
Administrative Building	0	0	5

Lewis County					
Lewis County	Washington				
75,081	6,971,406				
75,455	6,724,543				
-0.5%	3.7%				
75,455	6,724,540				
5.9%	6.4%				
22.2%	22.9%				
19.0%	13.6%				
50.0%	50.0%				
93.1%	81.2%				
0.8%	4.0%				
1.8%	1.9%				
1.0%	7.9%				
0.2%	0.7%				
3.1%	4.4%				
9.4%	11.9%				
84.9%	71.0%				
	Lewis County 75,081 75,455 -0.5% 75,455 5.9% 22.2% 19.0% 50.0% 93.1% 0.8% 1.8% 1.8% 1.0% 0.2% 3.1% 9.4%				

#### Table 2.1 Selected Demographic Data<sup>1</sup> Lewis Countv

## 2.3 District Facilities

The Toledo School District has four campuses (elementary, middle and high school plus an alternative school) and several other facilities including a district office

<sup>&</sup>lt;sup>1</sup>Quick Facts for Lewis County, US Census Bureau, <u>http://quickfacts.census.gov/qfd/states/53/53041.html</u>

building, softball complex and bus garage. Please see table 2.2 for a complete listing of school facilities and applicable square footages.

	Di	strict Facilit	ies					
District Pre-Disaster Mitigation Summary								
Campus / Building	Building Condition Rating	Number of Floors	Building Area	Year Built	Gross Square Feet	Structural System		
TOLEDO SCHOOL DISTRICT			1	•				
Cowlitz Prairie Academy								
Portable	Ratings Not Started	1	Main Area	1994	0			
District Offices								
district office	Ratings Not Started	1	Area					
Toledo Elementary School								
Concessions	Ratings Not Started	1						
			Area 1	1900	1			
Covered Play	63.96% Fair	1						
			Area 1	1996	1,200	FLT		
ELF Building	Ratings Not Started	1	A	1000	4 207	<b>F</b> 1 <b>T</b>		
Main Building	78.66% Fair	1	Area 1	1900	1,397	FLT		
Main buluing	78.00% Fail	1	1	1954	9,504	W2		
			10	2004	1,072	W2		
			11	1954	10,259	W2		
			12	1954	1	W2		
			13	1995	188	W2		
			14	1996	7,844	RM1L		
			15	1996	2,412	W2		
			16	1996	2,676	W2		
			17 18	1996	2,736	W2		
			18 19	1996 1954	480 960	W2 W2		
			2	1954	68	W2 W2		
			20	1954	2,695	W2		

Table 2.2 District Facilities

Campus / Building	Building Condition Rating	Number of Floors	Building Area	Year Built	Gross Square Feet	Structural System
			21	1954	1	W2
			3	1954	340	W2
			4	1954	864	W2
			5	1995	600	W2
			6	1995	492	W2
			7	1954	256	W2
			8	1954	9,383	W2
			9	1954	1	W2
Portable	Ratings Not Started	1	Area 1	1900	1	МН
Toledo High School						
Concessions	Ratings Not Started	2				
			Area 1	1900	1	
Greenhouse	Ratings Not Started	1				
			Area 1	1900	1	
Main Building	64.39% Fair	1				
			1	1975	13,769	RM1L
			2	1975	7,869	RM1L
			3	1975	21,901	RM1L
			4	1975	11,011	RM1L
			5	1975	2,562	RM1L
			6	1975	2,280	RM1L
			7	1975	1,586	RM1L
Stadium	Ratings Not Started	1				
			Area 1	1900	1	
SW Outbuilding	Ratings Not Started	1				
			Area 1	1900	1	

Campus / Building	Building Condition Rating	Number of Floors	Building Area	Year Built	Gross Square Feet	Structural System
Toledo Middle School						
Classroom Bldg. (Bldg #2)	82.18% Fair	2				
			1	1952	1,207	C2L
			11	1952	2,951	W2
			12	1952	128	W2
			13	1952	971	W2
			14	1952	99	W2
			15	1952	1,271	W2
			16	1952	316	W2
			2	1952	200	C2L
			3	1952	125	C2L
District Garage/Shop	Ratings Not Started	1				
			Area			
District Storage	Ratings Not Started	1				
			Area			
Main Building (Bldg. #1)	80.14% Fair	2				
			1	1952	10,914	C2L
			11	1952	512	W2
			12	1995	872	W2
			13	1952	8,854	W2
			14	1952	2,753	W2
			15	1952	154	W2
			16	1995	2,418	W2
			17	1952	6,385	W2
			18	1952	124	W2
			19	1952	1	W2
			2	1952	297	C2L
			20	1952	1,065	W2

Campus / Building	Building Condition Rating	Number of Floors	Building Area	Year Built	Gross Square Feet	Structural System
		3		1952	353	C2L
		4		1952	476	C2L
		5		1952	1	C2L
Playshed	84.83% Fair	1				
		2	1	1989	4,200	S3
Wood Shop	63.01% Fair	1				
		1		1969	4,264	W2

The district plans to resubmit a bond issue that failed to get approval in 2014 for a major remodel of the high school. No seismic retrofits have been completed for any district buildings and the district has no buildings with major historical significance.